

Law of the Sea Information Circular

LOSIC No. 18

October 2003

Division for Ocean Affairs and the Law of the Sea Office of Legal Affairs

United Nations New York

IF ANY INFORMATION CONTAINED IN THIS LAW OF THE SEA INFORMATION CIRCULAR IS REPRODUCED IN WHOLE OR IN PART, DUE ACKNOWLEDGMENT SHOULD BE GIVEN TO:

THE DIVISION FOR OCEAN AFFAIRS AND THE LAW OF THE SEA, OFFICE OF LEGAL AFFAIRS, UNITED NATIONS SECRETARIAT

FOREWORD

This is the eighteenth issue of the Law of the Sea Information Circular (LOSIC), a periodic publication of the Division for Ocean Affairs and the Law of the Sea (DOALOS), Office of Legal Affairs. Its objective is to communicate to all States and entities information on actions taken by States Parties in implementing the United Nations Convention on the Law of the Sea (the Convention), in particular regarding the deposit obligation, as well as to report on activities undertaken by DOALOS in this respect.

The purpose of LOSIC is also to assist States Parties to the Convention to discharge their obligations by giving due publicity to information in accordance with the Convention. This is of particular importance to coastal States, which are obliged under the Convention, inter alia, to give due publicity with regard to (i) charts and lists of geographical coordinates (articles 16(2), 47(9), 75(2), 76(9) and 84(2)); (ii) laws and regulations relating to innocent passage (article 21(3)); and (iii) laws and regulations relating to transit passage through straits used for international navigation adopted by States bordering straits (article 42(3)).

ANNEX III - MARITIME ZONE NOTIFICATIONS	36
ANNEX IV - TEXTS OF NOTIFICATIONS RELATING TO A TEMPORARY SUSPENSION OF THE INNOCENT PASSAGE BY MEXICO	38
ANNEX V - LISTS OF CONCILIATORS, ARBITRATORS AND EXPERTS	45
I. LISTS OF CONCILIATORS AND ARBITRATORS NOMINATED UNDER ARTICLE 2 OF ANNEXES V AND VII TO THE CONVENTION	45
1. List of conciliators nominated under article 2 of annex V to the Convention	45
2. List of arbitrators nominated under article 2 of annex VII to the Convention	46
II. LIST OF EXPERTS FOR THE PURPOSES OF ARTICLE 2 OF ANNEX VIII (SPECIAL ARBITRATION) TO THE CONVENTION	49
 List of experts in the field of fisheries maintained by the Food and Agriculture Organization of the United Nations (communicated on 27 September 2001) 	49
2. List of experts in the field of protection and preservation of the marine environment maintained by the United Nations Environment Programme (communicated on 8 November 2002)	50
 List of experts in the field of marine scientific research maintained by the Intergovernmental Oceanographic Commission of UNESCO (communicated on 5 November 2002) 	57
4. List of experts in the field of navigation, including pollution from vessels and by dumping, maintained by the International Maritime Organization (communicated on 11 June 2003)	69

I. INFORMATION RELATING TO THE CONVENTION, THE AGREEMENT RELATING TO THE IMPLEMENTATION OF PART XI OF THE CONVENTION AND THE AGREEMENT FOR THE IMPLEMENTATION OF THE PROVISIONS OF THE CONVENTION RELATING TO THE CONSERVATION AND MANAGEMENT OF STRADDLING FISH STOCKS AND HIGHLY MIGRATORY FISH STOCKS

A. Status of the Convention and of the Agreements

1. Table recapitulating the status of the Convention and of the related Agreements, as at 31 October 2003

Agreement for the implementation of the

Agreement relating to the
implementation of Part XI of the
the Law of the SeaState or entity(in force as from 16 November 1994)Agreement relating to the
implementation of Part XI of the
ConventionConvention
(in force as from 28 July 1996)

State or entity	United Nations Convention on the Law of the Sea (in force as from 16 November 1994)		Agreement relating to the implementation of Part XI of the Convention (in force as from 28 July 1996)		Agreement for the implementation of the provisions of the Convention relating to the conservation and management of straddling fish stocks and highly migratory fish stocks (in force as from 11 December 2001)	
Italicized text indicates non- members of the United Nations; Shaded row indicates landlocked States	Signature″ (# - declaration)	Ratification; formal confirmation(fc); accession(a); succession(s); (# - declaration)	Signature	Ratification; formal confirmation(fc); accession(a); definitive signature(ds); participation(p); ¹ simplified procedure (sp); ²	Signature ″ (#	

State or entity	the L	ions Convention on .aw of the Sea om 16 November 1994)	imple	greement relating to the ementation of Part XI of the Convention force as from 28 July 1996)	Agreement for the implementation of the provisions of the Convention relating to the conservation and management of straddling fish stocks and highly migratory fish stocks (in force as from 11 December 2001)		
Italicized text indicates non- members of the United Nations; Shaded row indicates landlocked States	Signature″ (# - declaration)	Ratification; formal confirmation(fc); accession(a); succession(s); (# - declaration)	Signature	Ratification; formal confirmation(fc); accession(a); definitive signature(ds); participation(p); ¹ simplified procedure (sp); ²	Signature [″] (# - declaration or statement)	Ratification; accession(a) ³ (# - declaration)	
Chad	"						
Chile	#	#25 August 1997	"	25 August 1997 (a)			
China	"	#7 June 1996		7 June 1996 (p)	#		
Colombia	"	04.1					
Comoros	"	21 June 1994					
Congo	"					4.4. 11.4000 (.)	
Cook Islands	"	15 February 1995		15 February 1995 (a)		1 April 1999 (a)	
Costa Rica	#	21 September 1992	"	20 September 2001 (a)	"	18 June 2001 (a)	
Côte d'Ivoire		26 March 1984		28 July 1995 (sp)			
Croatia	"	#5 April 1995 (s)		5 April 1995 (p)			
Cuba	#	#15 August 1984	"	17 October 2002 (a)			
Cyprus	"	12 December 1988	"	27 July 1995		25 September 2002 (a)	
Czech Republic	"	#21 June 1996	"	21 June 1996			
Democratic People's Republic of Korea	"						
Democratic Republic of the Congo	"	17 February 1989					
Denmark	"		"		"		
Djibouti	"	8 October 1991					
Dominica	"	24 October 1991					
Dominican Republic	"						
Ecuador							
Egypt	"	#26 August 1983	"		"		
El Salvador	"						
Equatorial Guinea	"	21 July 1997		21 July 1997 (p)			
Eritrea							

State or entity	United Nations Convention on the Law of the Sea (in force as from 16 November 1994)	Agreement relating to the implementation of Part XI of the Convention (in force as from 28 July 1996)	Agreement for the implementation of the provisions of the Convention relating to the conservation and management of straddling fish stocks and highly migratory fish stocks (in force as from 11 December 2001)
-----------------	---	--	--

Losic No. 18 (2003)

State or entity	United Nations Convention on the Law of the Sea (in force as from 16 November 1994)	Agreement relating to the implementation of Part XI of the Convention (in force as from 28 July 1996)	Agreement for the implementation of provisions of the Convention relating to conservation and management of straddling fish stocks and highly migra fish stocks (in force as from 11 December 2001)	
Italicized text indicates non- members of the United Nations; Shaded row indicates landlockedtStates a	Ratification; formal confirmation(fc); Signature accession(a); (# - succession(s); (# - declaration) i declaration)	Ratification; formal confirmation(fc); accession(a); definitive signature(ds); participation(p); ¹ simplified i t procedurea(sp); ² 0(fc); R	m	

Agreement for the implementation of the

United Nations Convention on the Law of the Sea (in force as from 16 November 1994) Agreement relating to the implementation of Part XI of the Convention (in force as from 28 July 1996)

Losic No. 18 (2003) DOALOS/OLA - United Nations

State or entity

State or entity	United Nations Convention on the Law of the Sea (in force as from 16 November 1994)		Agreement relating to the implementation of Part XI of the Convention (in force as from 28 July 1996)		Agreement for the implementation of the provisions of the Convention relating to th conservation and management of straddling fish stocks and highly migrator fish stocks (in force as from 11 December 2001)	
Italicized text indicates non- members of the United Nations; Shaded row indicates landlocked States	Signature″ (# - declaration)	Ratification; formal confirmation(fc); accession(a); succession(s); (# - declaration)	Signature	Ratification; formal confirmation(fc); accession(a); definitive signature(ds); participation(p); ¹ simplified procedure (sp); ²	Signature ″ (# - declaration or	

			provisions of the Co conservation a straddling fish stocl fish	implementation of the onvention relating to the nd management of ks and highly migratory stocks 11 December 2001)
			Signature ″ (# - declaration or statement)	Ratification; accession(a) ³ (# - declaration)
Thailand The former Yugoslav	"			

State or entity	United Nations Convention on the Law of the Sea (in force as from 16 November 1994)	Agreement relating to the implementation of Part XI of the Convention (in force as from 28 July 1996)	Agreement for the implementation of the provisions of the Convention relating to the conservation and management of straddling fish stocks and highly migratory fish stocks (in force as from 11 December 2001)
Italicized text indicates non- members of the United Nations; Shaded row indicates landlocked States	Signature″ (# - declaration)		

Losic No. 18 (2003) DOALOS/OLA - United Nations

State or entity	the l	ions Convention on . aw of the Sea om 16 November 1994)	imple	reement relating to the mentation of Part XI of the Convention Dece as from 28 July 1996)	Agreement for the implementation of the provisions of the Convention relating to the conservation and management of straddling fish stocks and highly migratory fish stocks (in force as from 11 December 2001)
talicized text indicates non- nembers of the United Nations; Shaded row indicates andlocked States	Signalure″ (# - declalation)	Ratification; formal confirmation(fc); accession(a); succession(s); (# - declaration)	Signature	Ratification; formal confirmation(fc); accession(a); definitive signature(ds); participation(p); ¹ simplified procedure (sp); ²	

Losic No. 18 (2003) DOALOS/OLA - United Nations

2. <u>Settlement of disputes mechanism</u>

a) <u>Settlement of disputes mechanism under the Convention:</u> <u>Choice of procedure under article 287 and optional exceptions to applicability of Part XV, Section 2, of the Convention under article 298 of the Convention</u>

Articles 287 and 298 of the Convention read as follows:

Article 287 Choice of procedure

1. When signing, ratifying or acceding to th

Article 298 Optional exceptions to applicability of section 2

1. When signing, ratifying or acceding to this Convention or at

Losic No. 18 (2003)

	Declara	Ch ations under article 287	e order of preference) ¹	Optional exceptions to applicability of Part XV, Section 2, of the Convention (Declarations under article 298)	
State	International Tribunal for the Law or the Sea	International Court of Justice (ICJ)	An arbitral tribunal constituted in accordance with Annex VII	A special arbitral tribunal constituted in accordance with Annex VIII	Declarations indicating that the State does not accept any one or more of the procedures provided for Part XV, Section 2 (compulsory procedures entailing binding decisions) with respect to one or more of the following categories of disputes:
Cape Verde (upon ratification)	1	2	-	-	Disputes referred to in article 298, paragraph 1 (b), of the Convention;
Chile (upon ratification)	1	-	-	2	Disputes referred to in article 298, paragraph 1 (a), (b) and (c) of the Convention;
Croatia (on 4 November 1999)	1	2	-	-	
Cuba (upon ratification)	-	Cuba rejects the ICJ jurisdiction for any types of disputes	-	-	Consequently, Cuba does not accept the jurisdiction of the International Court of Justice with respect to the provisions of articles 297 and 298;
Egypt (upon ratification)	-	-	1	-	
Equatorial Guinea (on 20 February 2002)		No declarat	tion under article 287 ma	ade	Disputes referred to in article 298, paragraph 1 (a), of the Convention;
Finland (upon ratification)	1	1	-	-	
France (upon ratification)		No declarat	ade	Disputes referred to in article 298, paragraph 1 (a), (b) and (c) of the Convention;	
Germany (upon accession)	1	3	2	-	
Greece (upon ratification)	1	-	-	-	
Guinea-Bissau (upon ratification)	-	Guinea-Bissau rejects the ICJ jurisdiction for any types of disputes;	-	-	-

 $\label{eq:choice} Choice \mbox{ of procedure} \\ \mbox{Declarations under article 287 (numbers indicate the order of preference)}^{1}$

Optional exceptions to applicability of Part XV, Section 2, of the Convention (Declarations under article 298)

International Tribunal for the Law or the Sea

State

Losic No. 18 (2003)

	Declar	Optional exceptions to applicability of Part XV, Section 2, of the Convention (Declarations under article 298)			
State	International Tribunal for the Law or the Sea	International Court of Justice (ICJ)	An arbitral tribunal constituted in accordance with Annex VII	A special arbitral tribunal constituted in accordance with Annex VIII	Declarations indicating that the State does not accept any one or more of the procedures provided for Part XV, Section 2 (compulsory procedures entailing binding decisions) with respect to one or more of the following categories of disputes:
Uruguay (upon signature and confirmed upon ratification)	1	-	-	-	Disputes referred to in article 298, paragraph 1 (b), of the Convention.

b)

II. OBLIGATIONS OF DEPOSIT AND DUE PUBLICITY

Coastal States, under article 16, paragraph 2, article 47, paragraph 9, article 75, paragraph 2, and article 84, paragraph 2, of UNCLOS, are required to deposit with the Secretary-General of the United Nations charts showing straight baselines and archipelagic baselines as well as the outer limits of the territorial sea, the exclusive economic zone and the continental shelf; alternatively, the lists of geographical coordinates of points, specifying the geodetic datum, may be substituted. Coastal States are also required to give due publicity to all these charts and lists of geographical coordinates. Furthermore, under article 76, paragraph 9, coastal States are required to deposit with the Secretary-General charts and relevant information permanently describing the outer limits of the continental shelf extending beyond 200 nautical miles. In this case, due publicity is to be given by the Secretary-General. Together with the submission of their charts and/or lists of geographical coordinates, States parties are required to provide appropriate information regarding original geodetic datum.

In this connection, it should be noted that the deposit of charts or of lists of geographicalfsat0.00o5hm3eo3(cal)t.00o5 TD-0.07relenfires ar1s tse Secretaryral of the United Nations is an international act by a State party to UNCLOS in order to conform with the

into force of UNCLOS. Thisdressed to the l e t t e r b y Nations or other person considered as representing 4bfsatthe State party. The mere existence or adoption of legislation or te conclsion of a maritisme boundary delimitation treaty registered with the Secretariat, e v e n Secretary-General under the Convention.

> In resolution 57/141 of 12 December 2002, the General Assembly once again encouraged States parties to the Convention to deposit with the g e o g r a p obligations (see annex 1).

A c t i n g Assembly resolution 49/28 of 6 December 1994, the Information Circular that have already been issued give ample evidence of the practice of States in this respect. The texts of the relevant legislation together with illustrative maps are then published in the Law of the Sea Bulletin.

In addition, States continue to discharge their obligations of due publicity regarding sea lanes and traffic separation schemes under articles 22, 41 and 53 of UNCLOS, inter alia, through IMO, which provides for the adoption of ships' routeing systems under SOLAS regulation V/8 and the adoption or amendment of traffic separation schemes (TSS) in rules 1 (d) and 10 of Convention on the International Regulations for Preventing Collisions at Sea, 1972 (COLREG). Guidelines and criteria developed by IMO for the adoption of routeing measures are contained in the IMO General Provisions on Ship's Routeing (IMO Assembly resolution A.572 (14), as amended). These measures include traffic separation schemes (TSS), two-way routes, recommended tracks, areas to be avoided, inshore traffic zones, roundabouts, precautionary areas and deep-water routes. Information on recent new and amended traffic separation schemes and associated routeing measures is contained in annexes to the reports of the Maritime Safety Committee on its 75th and 76th sessions (documents MSC 75/24, Annex 6 and MSC 76/23. Annex 10).

Accordingly, upon a State becoming a State Party to the Convention, the Division informs the State concerned of the deposit and due publicity B. <u>Information on activities undertaken</u> <u>by the Division for Ocean Affairs</u> <u>and the Law of the Sea</u>

1. <u>Communications addressed to States Parties</u> for the purpose of assisting them to comply with their deposit and due publicity obligations <u>under the Convention</u>

During the period between April 2003 and October 2003, the Division transmitted the following notes verbales to the States Parties indicated, recalling their deposit and due publicity obligations and offering its assistance with a view to ensuring compliance:

(a) Note verbale MZ/SP/53 addressed to Albania, requesting the submission of charts or lists of geographical coordinates of baselines and various maritime limits pursuant to articles 16(2), 47(9), 75(2), 84(2) and 76(9);

(b) Note verbale TS/IP/SP/53, addressed to Albania, requesting the submission of laws and regulations relating to innocent passage through the territorial sea pursuant to article 21(3).

2.

ANNEX I RECAPITULATIVE INFORMATION ON SUBMISSIONS BY STATES PARTIES IN COMPLIANCE

			Maritime Zone Notification		Charts Coordinates
State Party	Deposit and due publicity	Relevant article(s) of the Convention	No.	See LOSIC No.	Or relevant Acts Treaties published in / available at
Costa Rica	Deposit of a chart showing the limits of the exclusive economic zone in the Pacific Ocean	75(2)	M.Z.N. 13. 1996. LOS of 27 January 1997	5 and 9	Illustrative map in LOSIC No. 9 DOALOS/OLA
Cyprus	Confirmation that the list of geographical coordinates and chart (straight baselines) previously submitted were still valid and deposit thereof	16(2)	M.Z.N. 6. 1996. LOS of 30 June 1996	4 and 9	SP IV 1/, p. 41 Illustrative map in LOSIC No. 9

Equatorial Guinea

	29								
State Party	Deposit and due publicity		Relevant article(s) of the Convention	Maritime Zone Notification		Charts Coordinates			
				No.	See LOSIC No.	Or relevant Acts Treaties published in / available at			
Japan (<u>cont.</u>)	Deposit of charts showing the straight baselines and the limits of some parts of the territorial sea	Note: The straight baselines and the limits of the territorial sea shown [on these charts] are based on the provisions of the Law No. 30 of 1977 on the Territorial Sea and the Contiguous Zone and the Enforcement Order No. 210 of 1977 of the Law No. 30 of 1977 on the Territorial Sea and the Contiguous Zone	16(2)	M.Z.N. 20. 1998. LOS of 19 August 1998	8 and 9	Charts at DOALOS/OLA; Illustrative map in LOSIC No. 9 Law in <u>Law of the Sea Bulletin</u> No. 35			
	Deposit of charts showing the straight baselines and the limits of some parts of the territorial sea	Note: The straight baselines and the limits of the territorial sea shown [on these charts] are based on the provisions of the Law No. 30 of 1977 on the Territorial Sea and the Contiguous Zone and the Enforcement Order No. 210 of 1977 of the Law No. 30 of 1977 on the Territorial Sea and the Contiguous Zone	16(2)	M.Z.N. 21. 1998. LOS of 30 November 1998	8 and 9	Charts at DOALOS/OLA; Illustrative map in LOSIC No. 9 Law in <u>Law of the Sea Bulletin</u> No. 35			
	Deposit of charts showing the straight baselines and the limits of some parts of the territorial sea		16(2)	M.Z.N. 26. 1999. LOS of 3 June 1999	10	Charts at DOALOS/OLA Illustrative map in LOSIC No. 9 and 10 Law in <u>Law of the Sea Bulletin</u> No. 35			
	Deposit of charts showing the straight baselines and the limits of some parts of the territorial sea		16(2)	M.Z.N. 28. 1999. LOS of 28 June 1999	10	Charts at DOALOS/OLA Illustrative map in LOSIC Nos. 9 and 10 Law in <u>Law of the Sea Bulletin</u> No. 35			
	Deposit by Japan of charts showing the straight baselines and the limits of some parts of the territorial sea	Notes: The straight baselines and the limits of the territorial sea shown on this chart are based on the provisions of the Law No. 30 of 1977 on the Territorial Sea and the Contiguous Zone and the Enforcement Order No. 210 of 1977 of the Law No. 30 of 1977 on the Territorial Sea and the Contiguous Zone Japan has thus completed the deposit of charts in accordance with article 16(2) of the Convention.	16(2)	M.Z.N. 33. 2000. LOS of 28 March 2000	11	Charts at DOALOS/OLA Illustrative map in LOSIC No. 11 Law in <u>Law of the Sea Bulletin</u> No. 35 No43s			

			Maritime Zone Notifica	ation	Charts Coordinates
State Party	Deposit and due publicity	Relevant article(s) of the Convention	No.	See LOSIC No.	Or relevant Acts Treaties published in / availabl4266 TD-0.0

			Maritime Zone Notification		Charts Coordinates	
State Party	Deposit and due publicity	Relevant article(s) of the Convention	No.	See LOSIC No.	Or relevant Acts Treaties published in / available at	
	Deposit of lists of geographical coordinates, as contained in: - Additional Protocol to the Agreement of 18 December 1995 between the Kingdom of Norway and the Kingdom of Denmark concerning the Delimitation of the Continental Shelf in the Area between Jan Mayen and Greenland and the Boundary between the Fishery Zones in the Area, 11 November 1997; and - Additional Protocol to the Agreement of 8 May 1980 between Norway and Iceland concerning Fishery and Continental Shelf Questions and the Agreement derived therefrom of 22 October 1981 on the Continental Shelf between Jan Mayen and Iceland, 11 November 1997	75(2); 84(2)	M.Z.N. 32. 2000. LOS of 14 March 2000	11	Charts at DOALOS/OLA Illustrative map in LOSIC No. 11 Additional Protocols in <u>Law of the</u> <u>Sea Bulletin</u> No. 39	
	Deposit of the list of geographical coordinates of points for drawing the baselines for measuring the width of the territorial sea around Svalbard, as contained in: Regulations of 1 June 2001 relating to the limit of the Norwegian territorial sea around Svalbard	16(2)	M.Z.N. 38. 2001. LOS of 8 June 2001	14	Regulation of 1 June 2001 in <u>Law of the Sea Bulletin</u> No. 46	

Deposit of the list of geographical coordinates of points as specified in the Regulations

ANNEX II

RECAPITULATIVE INFORMATION ON SUBMISSIONS BY STATES PARTIES IN COMPLIANCE WITH THEIR DUE PUBLICITY OBLIGATIONS

State Party	Due publicity	Relevant article(s) of the Convention	Reference provided in LOSIC No.	See also Maritime Zone Notification No.	Acts Charts Coordinates Treaties published in / available at
Argentina	1881 Boundary Treaty (Argentina and Chile)	42(3)	4, 5		

1984 Treaty of Peace and Friendship (Argentina and Chile)

State Party	Due publicity	Relevant article(s) of the Convention	Reference provided in LOSIC No.	See also Maritime Zone Notification No.	Acts Charts Coordinates Treaties published in / available at
Italy	Laws and regulations applicable to innocent passage through the territorial sea and to transit passage through straits used for international navigation; namely:	21(3); 42(3);	2; 5		Laws and Decrees at DOALOS/OLA;
	- Art. 83 of the Navigation Code;				Decree of 26 February 1993 in SP IV 2/, p. 69
	- Law 16 June 1912 (in Official Gazette of the Italian Republic of 27 June 1912, No. 151);				
	- Royal Decree 24 August 1933, No. 2423 (in Official Gazette of the Italian Republic of 22 May 1934, No. 130);				
	- Decree of the Minister of Merchant Marine of 8 May 1985 relating to the Strait of Messina (in Official Gazette of the Italian Republic of 11 May 1985, No. 110);				
	 Decree of the Minister of Merchant Marine of 26 February 1993 relating to the Straits of Boniface (in Official Gazette of the Italian Republic of 2 March 1993, No. 50); 				
Myanmar	Law applicable to innocent passage through the territorial sea (Territorial Sea and Maritime Zones Law (Pyithu Hluttaw Law No. 3 of 1977))	21(3)	5		BL 3/, p.64
					TS <u>4</u> /, p. 230
Namibia	Namibia has not adopted or enacted legislation relating to the innocent passage through the territorial sea, neither sea lanes or traffic separation schemes have been established	21(3); 22(4)	5		
Oman	Charts (sea lanes and traffic separation schemes in the Strait of Hormuz, from Masirah to the Strait of Hormuz and in the Sultanate of Oman)	22(4); 41(6)	2	M.Z.N. 2. 1996. LOS of 20 February 1996	Charts at DOALOS/OLA

State Party	Due publicity	Relevant article(s) of the Convention	Reference provided in LOSIC No.	See also Maritime Zone Notification No.	Acts Charts Coordinates Treaties published in / available at
	- Exclusive Fishery Zone (Regulation of Fishery) Act 1975;	21(3)	7		TS <u>4</u> /, p.256; EEZ5/, p.263
	- Territorial waters and Maritime Zone Act 1976;				
Pakistan	- Exclusive Fishery Zone (Regulation of Fishery) Rules 1978 as amended in 1990;				
	- Territorial waters and Maritime Zone (Amendment) Act 1997 which amends the Territorial Waters and Maritime Zones Act 1976;				
1	I	21(3)57	1	1	I I

Saint Lucia Laws (excerpts) applicable to innocent passage through th142.44 71.i63hr

T7 h9019(S2)9.9(a)-0.9tit a ci5819(r)5.9 (a)9.1(ndS2)9.9ea() 10Port % h9019o(r)5.9(i)5.1()1079ys)12.9(()597SeRenatin94.1(Ni)5.10eon94.189(850;)]TJ0 -3.65 TD0.039 Tc-0.0081 Tw[-S (R)5.2662.42uamrStic(ab1)5.2es.;

ANNEX III MARITIME ZONE NOTIFICATIONS

SEYCHELLES

M.Z.N. 44. 2003. LOS (Maritime Zone Notification) 7 May 2003

Deposit by the Republic of Seychelles of the list of geographical coordinates of points pursuant to articles 75 and 84 of the Convention

On 24 April 2003, the Republic of Republic of Seychelles deposited with the Secretary-General, in accordance with article 75, paragraph 2, and article 84, paragraph 2, of the Convention, the following list of geographical coordinates:

List of geographical coordinates of points defining the outer limits of the exclusive economic zone and the continental shelf of the Republic of Seychelles as specified in the Maritime Zones Act, 1999 - Maritime Zones (Exclusive Economic Zone and Continental Shelf) Order, 2002 (S.I. 27 of 2002).

The aforementioned Order will be published in Law of the Sea Bulletin No. 52. The original of the list of geographical coordinates may be consulted at the Secretariat (Division for Ocean Affairs and the Law of the Sea, Office of Legal Affairs, DC2-0450, telephone: (212) 963-3962 or fax: (212) 963-5847).

SEYCHELLES


M.Z.N. 44. 2003 LOS (Notification Zone Maritime) 7 mai 2003

Dépôt par la République des Seychelles d'une liste de coordonnées géographiques des points en vertu des articles 75 et 84 de la Convention

Le 24 avril 2003, la République des Seychelles a déposé auprès du Secrétaire général, conformément au paragraphe 2 de l'article 75 et au paragraphe 2 de l'article 84 de la Convention, la liste suivante de coordonnées géographiques:

Liste de coor données géographiques des points pour établir les limites extérieures de la zone économique exclusive et du plateau continental de la République des Seychelles, telle que définie par le Décret Zones Maritimes, 1999 (la Zone économique exclusive et le plateau continental), 2002 (S.I. 27 de 2002).

Le Décret mentionné ci-dessus sera publié dans le Bulletin du droit de la mer no. 52. Le texte authentique de la liste des coordonnées géographiques peut être consulté au Secrétariat (Division des affaires maritimes et du droit de la mer du Bureau des affaires juridiques et du droit de la mer, DC2-0450, téléphone: (212) 963-3962 ou télécopie: (212) 963-5847).



ANNEX IV TEXTS OF NOTIFICATIONS RELATING TO A TEMPORARY SUSPENSION OF THE INNOCENT PASSAGE BY MEXICO

LETTER DATED 6 AUGUST 2003

[Unofficial translation]

"Permanent Mission of Mexico

"ONU4925

New York, 6 August 2003

Mr. Secretary-General,

"I have the honour to refer to article 25, paragraph 3, of the United Nations Convention on the Law of the Sea, signed in Montego Bay on 10 December 1982 and, following our ONU1292 of 4 March 2003, I inform you that the Government of Mexico will suspend the innocent passage of foreign ships in the territorial sea during the following periods of time:

(a) In front of "Roca Partida" and "Punta Zapotitlán", Veracruz

(a) - Lat. 18° 52'.3 N. Long. 095° 05'.8 W.
(b) - Lat. 18° 40'.2 N. Long. 094° 42'.5 W.
(c) - Lat. 18° 43'.8 N. Long. 095° 10'.2 W.
(d) - Lat. 18° 32'.2 N. Long. 094° 47'.0 W.

Helicopters MID-902 EXPLORES will conduct armed target practice in the target polygon situated in front of "Roca Partida" and "Punta Zapotitlán", Veracruz.

Periods: From 13 to 23 August 2003

"I would be grateful if this note could be duly published.

"I would like to take this opportunity to reiterate the assurances of my highest and distinguished consideration.

Signed Luis Alfonso De Alba Deputy Permanent Representative of Mexico to the United Nations"



<u>}</u>		
-		
r ···-		
~~ X		
/ <u></u>		
-		
-		
•		
	· · · · · · · · · · · · · · · · · · ·	
*		
		4
ONU4925		
	Nueva	
Schor Secretario General,		
bener beeretand veneral,		

LETTER DATED 17 OCTOBER 2003

[Unofficial translation]

"Permanent Mission of Mexico

"ONU6707

New York, 17 October 2003

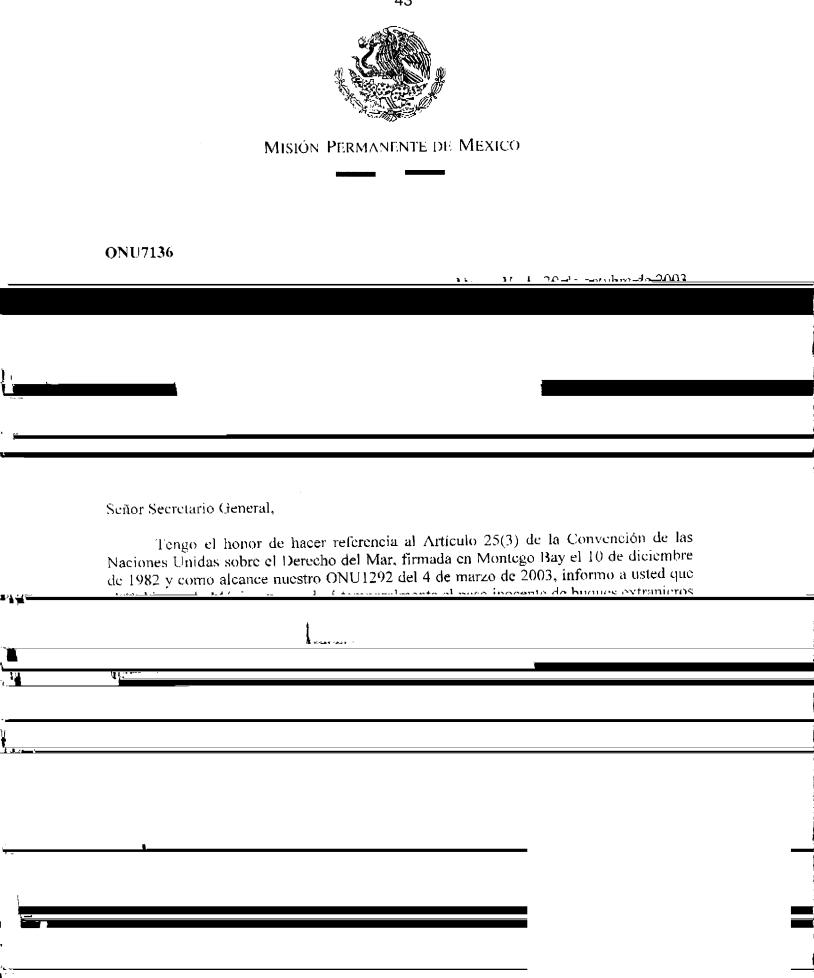
Mr. Secretary-General,

"I have the honour to refer to article 25, paragraph 3, of the United Nations Convention on the Law of the Sea, signed in Montego Bay on 10 December 1982 and, following our ONU1292 of 4 March 2003, I inform you that the Government of Mexico will suspend the innocent passage of foreign ships in the territorial sea during the following periods of time:

	42	-
۲ <u>ــــــــــــــــــــــــــــــــــــ</u>		=
		_
		=

		=
		=
)==`		
•		
		۰ <u>۰</u>
	-5yn	
· · · · · · · · · · · · · · · · · · · ·		
7. 7.		
		=
	<u>a</u>	
- 1 		=

LETTER DATED 30 OCTOBER 2003



State Party

Conciliators - Nominations

Date of deposit of notification with the Secretary-General

State Party	Arbitrators - Nominations	Date of deposit of notification with the Secretary-General
Indonesia	Prof. Dr. Hasjim Djalal, M.A Dr. Etty Roesmaryati Agoes, SH, LLM. Dr. Sudirman Saad, D.H., M.Hum Lieutenant Commander Kresno Bruntoro, SH, LLM	3 August 2001
Italy	Professor Umberto Leanza Professor Tullio Scovazzi	23 September 1999
Japan	Ambassador Hisashi Owada, President of the Japan Institute of International Affairs Ambassador Chusei Yamada, Professor Waseda University Dr. Soji Yamamoto, Professor Emeritus Tohoku University	

State Party	Nominations
Democratic Republic of the Congo	Mr. Sayeman Bula-Bula, Professeur de droit de la mer, Université de Kinshasa
Egypt	Dr. Hussein Kamal Badawi, Head, Marine and Fisheries Institute Dr. M. Amin Ibrahim, Head, Fisheries Department Dr. Khamis Abdel Hamid Hussein, Head, Fish Seeds Lab. Dr. Ahmed Fawzi Alquarashili, Head, Fisheries Economy Lab. Dr. Abdou Abdallah Alwayes, Head, Nets and Fishing Methods Lab.
Indonesia	Prof. Dr. Aprilani Soegiarto, M.Sc Ir.Johanes Widodo, M.S. Ph.D
Iraq	Mohamed Mahmud Halwas, Engineer, Director, Development Fish Resources Division Daud Salman Daud, University Degree (Marine), Development Fish Resources Division
Italy	Prof. Tullio Scovazzi, Professor of International Law, Second Faculty of Law, University of Milan Dr. Gian Piero Francalanci, Geologist for AGIP, Italian National Oil Company
Japan	Kunio Yonezawa, former Deputy Director General, Fisheries Agency Moritaka Hayashi, Professor, Waseda University School of Law
Mexico	Jerónimo Ramos Saenz Pardo Antonio J. Díaz de León Corral
Uganda	Dr. Faustino L. Orach-Meza, Commissioner for Fisheries, Fisheries Department, Entebbe Prof. John Okedi, Makerere University, Department of Zoology & Fisheries, Kampala
United Kingdom of Great Britain and Northern Ireland	Dr. Robin Cook, Fisheries Research Services, Scottish Office, Agriculture, Environment and Fisheries Department
Uruguay	Prof. Guillermo Arena Dr. Hebert Nion Girado

2. List of experts in the field of protection and preservation of the marine environment maintained by the United Nations Environment Programme (communicated on 8 November 2002)

<u>NOTE:</u> Several States Parties have included in their communications to UNEP also experts in the fields of fisheries, marine scientific research and navigation. Their names are included in the footnotes.

State Party	Experts Nominated	Designation
Australia	Prof. Graeme Kelleher AO	Chair, Marine Sector Advisory Committee of Australia's Commonwealth Scientific and Industrial Research Organization, Great Barrier Reef Marine Park Authority
	Associate Prof. Samuel Bateman AM RAN (Rtd)	Principal Research Fellow and Associate Professor, Centre for Marine Policy at the University of Wollongong
Austria 4/	Dr. Michael Stachowitsch	University of Vienna
Austria <u>1</u> /	Dr. Bernhard Riegl	University of Vienna

Losic No. 18 (2003) DOALOS/OLA - United Nations

State Party	Experts Nominated	Designation
Costa Rica	Sr. Geovanny Bassey	Area de Conservación Guanacaste
	Sr. Gerardo Barboza	Area de Conservación Tempisque
Czech Republic	Dr. Vladimír Kopal	Professor of Law, Charles University, Prague
Democratic Republic of the Congo	Mr. Mpiana Kalala	Directeur de Cabinet et Conseiller Juridique du Ministère de l'Environnement, Conservation de la Nature et Tourisme
Democratic Republic of the Congo	Mr. Kalibu Kahozi	Directeur Chef de Service National du Développement de la Pêche, Ministère de l'Environnement, Conservation de la Nature et Tourisme
	Dr. Abdelrahman Salama	Specialist in the field of protection of the marine environment
Egypt	Prof. Mahmoud El Said	University of Alexandria and Director, Development of Red Sea Resources
	Prof. Mohamed A. Fawzy	Egyptian Agency for Environment Affairs
	Mr. Jean-Claude Chauvin	National Museum of Natural History
France <u>4</u> /	Mr. Michel Girin	Director of CEDRE
Combia E/	Ms. Ndey Isatou Njie	Executive Director, National Environment Agency
Gambia <u>5</u> /	Ms. Isatou Sissoho	Principal Scientific Officer, Department of Water Resources

 $\frac{4}{/}$ <u>Fisheries experts</u>:

 $\frac{5}{/}$ <u>Fisheries Experts</u>:

Navigation including Pollution from Vessels:

Mr. André Forest, IFREMER;

Mr. Jean-Luc Prat, Faculty of Law and Economic Sciences, Brest.

Marine scientific research experts:

Mr. Jean Mascle, Oceanographical Observatory, CRNS University;

Mr. Elie Jarmache, IFREMER.

Navigation experts:

Mr. Loic Courcoux, Chief teacher of first class marine teaching;

Mr. Michel Meynet, Assistant Director of sea transport of harbors and coast.

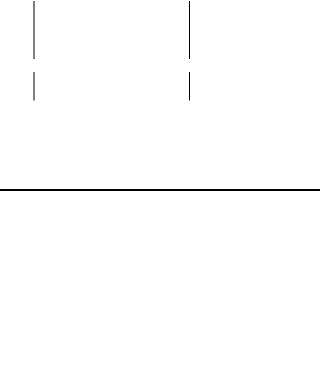
Mr. Ousman Drammeh, Director, Department of Fisheries;

Mr. Amadou Saine, Fisheries Officer, Department of Fisheries.

Mr. Nicolas Blell, Director, Technical Services, Gambia Ports Authority.

State Party	Experts Nominated	Designation
	Mr. Grigori Abramia	Manager, Black Sea Protection Conventional Service

Georgia <u>6</u>/



Losic No**B**18 (203)

State Party	Experts Nominated	Designation
Pakistan 8/	Dr. Syed M. Hussain	Professor, Centre of Excellence in Marine Biology, Karachi
ranislan o/	Dr. Pirzada U. Siddiqui	Assistant Professor, Centre of Excellence in Marine Biology, Karachi
	Mr. Antonio La Vina	Under-Secretary for Legal and Legislative Affairs, Dept. of Environment and Natural Resources
Philippines	Dr. Marie A. Meñez	Assistant Professor in Marine Science, University of Rhode Island
	Dr. Gil Jacinto	Associate Professor in Marine Science, University of Liverpool
Denviklia of Koroa	Prof. Chu-Hwan Koh	Professor of Marine Biology, Department of Oceanography, Seoul National University
Republic of Korea	Prof. Kwang-Woo Lee	Professor of Chemical Oceanography, College of Natural Sciences, Hanyang University
Russian Federation	Yurdi Yudintsev	Deputy Minister, Ministry of Protection of the Environment and Natural Resources
Saint-Lucia	Mr. Cletus Springer	Permanent Secretary, Ministry of Planning, Development and Environment
Samt-Lucia	Mr. Horace Walter	Chief Fisheries Officer, Ministry of Agriculture, Lands, Fisheries and Forestry

Mr. Mohammed Moazzam Khan - Marine Fisheries Department Mr. Jameel Ahmed - Ministry of Food and Agriculture <u>Marine Scientific Research:</u> Dr. Rukksana Anjum - Ministry of Food and Agriculture

⁸/ <u>Navigation including Pollution from Vessels and by Dumping:</u> Capt. Momood Ali Yusuf - Pakistan Marine Academy

Capt. Nasim Tariq - Pakistan National Shipping Corp.

Fisheries:

State Party	Experts Nominated	Designation	
	Mrs. F. Tuimalealiifano	Director, Dept. of Lands, Surveys and Environment	
Samoa <u>9</u> /	Mr. Sailimalo P. Liu	Assistant-Director, Dept. of Lands, Surveys and Environment	
	Mr. Lui Bell	Principal Fisheries Officer, Dept. of Agriculture, Forestry, Fisheries and Meteorology	
Senegal	Mr. Hadji Salif Diop	Spécialiste sur les questions marines et côtières, Ministère de l'Environnement et de la Protection de la Nature	
Seychelles	Mr. John Collie	Ag. Director, Division of Environment, Ministry of Foreign Affairs, Planning and Environment	
Seychenes	Ms. Suzanne Marshall	Senior Research Officer, Division of Environment, Ministry of Foreign Affairs, Planning and Environment	
	Prof. H.H. Costa	Zoologist, Vice-Chancellor, University of Kelaniya	
Sri Lanka	Prof. M.S. Wijeratne	Professor of Zoology and Dean of the Faculty of Science University of Kelaniya	
	Dr. Upali Amarasinghe	Senior Lecturer in Zoology, University of Kelaniya	
Sudan	Prof. Asim I. Elmagrabi	Yet to receive details	
Juudii	Dr. Eisa M. Elatif	Yet to receive details	
Tunisia	Mr. Béchir Talbi	Sous-Directeur de la flotte pour le domaine de la navigation y compris la pollution par les navires ou par immersion	
Tunisia	Mr. Fayçal Lassoued	Sous-Directeur de la navigation maritime pour le domaine de la protection et de la préservation du milieu marin	

 $[\]frac{9}{}$ <u>Fisheries experts</u>:

Mr. Ueta Faasili, Assistant Director (Fisheries), Department of Agriculture, Forestry, Fisheries and Meteorology;

Mr. Savali Time, Senior Fisheries Officer, Department of Agriculture, Forestry, Fisheries and Meteorology. <u>Marine Scientific Research experts</u>:

Mr. Atonio Mulipola, Senior Research Officer,

Department of Agriculture, Forestry, Fisheries and Meteorology.

Navigation experts:

Mr. Vaaelua Nofo Vaaelua, Secretary for Transport, Ministry of Transport.

		0.	
	State Party	Experts Nominated	Designation
-		Prof. Richard Macrory	Yet to receive details

BANGLADESH	
Rear Admiral M.H. KHAN National Oceanographic and Maritime Institute (NOAMI) Founder Chairman & Chief Adviser, 10/8, 9 th Floor, Eastern Plaza, Sonargaon Road, Hatirpool, DHAKA – 1205 Tel: 880 2 862 2696 Fax: 880 2 861 6934 e-mail: noami@bdcom.com BANGLADESH	Dr. Dipak KANTI DAS Prof. of Mechanical Engg, BUET & Member, Board of Governors of NOAMI National Oceanographic and Maritime Institute (NOAMI) 10/8, 9 th Floor, Eastern Plaza, Sonargaon Road, Hatirpool, DHAKA – 1205 Tel: 880 2 862 2696 Fax: 880 2 861 6934 e-mail: noami@bdcom.com BANGLADESH
BRAZIL	
Luiz Phillipe DA COSTA FERNANDES Vice-Admiral ® BRAZIL	Mr. Luiz Roberto SILVA MARTINS UFRGS - Universidade Federal do Rio grande do Sul - CECO- Centro de Estudoes de Geologia Costerra e Oceanica Campus do Vale - Predio 43/125 Av. Bento Goncalves 9500 91.541-970 Porto Alegne. KS Tel: 55-51-3166396 Fax: 55-51-3365011 BRAZIL
BULGARIA	
Dr. George JIEGAUM Institute of Ecology, 1113 Sofia Gagarin Str.2 Tel: 3592-241793 Fax: 3592-705498 BULGARIA	Mr. Emanuil D. KOSUHAROV Geological Institute Bulgarian Academy of Sciences "Akad.G.Bontchev" str. Bl.24 1113 Sofia Tel: 359-2-728010/7132246 Fax: 359-2-730268 BULGARIA

CAMEROON	
Dr. Jean FOLACK	Dr. Theodore DJAMA
Maître de Recherche	Chargé de Recherche
Station de Recherches Halieutiques et	Station de Recherches Halieutiques et
Oceanographiques (SRHO)	Oceanographiques (SRHO)
P.M.B. 77, Limbe	P.M.B. 77, Limbe
South West Province	South West Province
Fax: (237) 39 15 16/42 03 12/35 13 57	Fax: (237) 33 26 94
CAMEROON	CAMEROON
CHILE	
Sr. Félix GARCÍA VARGAS	Dr. Rodrigo NUÑEZ GUNDLACH
Capitán de Corbeta	Capitán de Corbeta
Servicio Hidrográfico y Oceanográfico	Servicio Hidrográfico y Oceanográfico
de la Armada de Chile	de la Armada de Chile
Errázuri 232, Playa Ancha	Errázuri 232, Playa Ancha
Casilla 324, Valparaíso	Casilla 324, Valparaíso
Tel: 56 32 28 26 97	Tel: 56 32 28 26 97
Fax: 56 32 28 35 37	Fax: 56 32 28 35 37
E-mail: <u>rnunez@shoa.cl</u>	E-mail: rnunez@shoa.cl
<u>http://www.shoa.cl</u>	http://www.shoa.cl
CHILE	CHILE

CHINA

Prof. Su JILAN Advisor to the Administrator Second Institute of Oceanography State Oceanic Administration P.O.Box 1207 - Hangzhou, Zhejiang 310012 Tel: (8610) 88 403 32 Fax: (8610) 8071539 E-mail: sujil@2gb.com.cn CHINA Dr. Xu XUN Department of Marine Biology State Oceanic Administration

COLOMBIA	
Mr. Jaime SANCHEZ CORTEZ Asesor Comisión Colombiana del Océano Calle 41 No.46-20 Santafé de Bogotá Tel: 57 1 222 0436 Fax: 57 1 222 0416 e-mail: jsanchez@andinet.com COLOMBIA	Capitán de Navío Carlos Alberto ANDRADE AMAYA Director Centro de Investigaciones Oceanográficas e Hidrográficas (CIOH) Centro de Investigaciones Oceanográficas e Hidrográficas, Escuela Naval Avenida el Bosque Cartagena Tele/fax: 57 56 694 286 e-mail: <u>dcioh@cioh.org.co</u> COLOMBIA
COTE D'IVOIRE	
Dr. Ya Nestor N'GORAN Au CRO 29, rue des Pêcheurs B.P. V 18 Abidjan Tel: 225 21 35 50 14 Fax: 225 21 35 11 55 e-mail: n'goran@cro-ird-ci COTE D'IVOIRE	Dr. Jaques ABÉ Au CRO 29, rue des Pêcheurs B.P. V 18 Abidjan Tel: 225 07 08 58 00 e-mail: <u>abé@cro-ird-ci</u> COTE D'IVOIRE
CUBA	

ECUADOR

Capitán de Navío-EM Fausto LOPEZ VILLEGAS Director del Instituto Oceanográfico de la Armada (INOCAR)

)Z
GERMANY	
Prof. Dr. Jens MEINCKE Zentrum für Meeres-und Klimaforschung Institut für Meeresforschung Troplowitzstr. 7 22529 Hamburg Tel: 49 40 42838 5985 Fax: 49 40 42838 4644 e-mail: meincke@ifm.uni-hamburg.de GERMANY	Mr. Dieter ROTH Bundesamt für Seeschiffahrt und Hydrographie Postfach 30 12 20 20305 Hamburg Tel: 4940 3190 2000 Fax: 4940 3190 5000 e-mail: roth@bsh.d400.de GERMANY
INDIA	
Dr. M. D. ZINGDE Scientist-In-Charge Regional Centre of National Institute of Oceanography Sea Shell Bungalows Versova, Mumbai – 400 061 Tel: 022 633 5549 Fax: 022 632 6426 e-mail: <u>maheshz@eudoramail.com</u> INDIA	Dr. B.R. SUBRAMANIAN Project Director ICMAM, Directorate of ICMAM NIOT Campus, Velacherry – Tambaram Main Road, Narayanapuram Pallikaranai – Village Chennai 601 302 Tel: 044 246 0274 Fax: 044 246 0657 e-mail: <u>brs@icmam.tn.nic.in</u> INDIA
ITALY	
Prof. Umberto LEANZA Department of Public Law University of Rome 'Tor Vergata' Via Lucullo, 11, 00187, Roma Tel/Fax: 39-6-488 5720 ITALY	Prof. Tullio TREVES Faculty of Law University of Milano Via Lusardi 2, Milano 20122 Tel: 392-583 023 59 Fax: 392-583 068 26 ITALY
IRAQ	
Dr. M. Mohamed ABDUL-RAZAK Director-General Marine Science Centre University of Basrah Basrah Tel: 417 730/410 958 Tlx: 207052 IRAQ	Dr. Najah ABOOD HUSSAIN Marine Science Centre University of Basrah Basrah Tel: 417 730/410 958 Tlx: 20752 IRAQ

MALAYSIA	
Miss Choo POH SZE Senior Fisheries Officer Fisheries Research Institute 11960 Batu Maung Penang Tel: 04 626 3925 Fax: 04 626 2210 MALAYSIA	Dr. Phang SIEW MOI Associate Professor Universiti Malaya 50603 Kuala Lumpur Tel: 03 759 4610 Fax: 03 756 8940 MALAYSIA

MAURITIUS

Mr. Munesh MUNBODH Principal Fisheries Officer Fisheries Division Ministry of Fisheries and Cooperatives Albion Fisheries Research Centre Albion, Petite Rivière Tel: 230 238 4925 Fax: 230 238 4184

Losic No. 18 (2003)

Dr. Vassili N. ZHIVAGODr. Anatoly L. KOLODKINHead. Division of the World Ocean, Climate and Earth SciencesDr. Anatoly L. KOLODKINMinistry of Science and TechnologiesB. Koptersky pr.Executive Secretary, National OceanographicMoscow 125319Committee of the Russian FederationTel: 7 095 151 758811, Tverskaya StreetFax: 7 095 152 0916Moscow 123 242RUSSIAN FEDERATIONTel: 7095 925 96 09e-mail: zhivago@minstp.ruPLISEIAN FEDERATIONPLISEIAN FEDERATION	RUSSIAN FEDERATION	
RUSSIAN FEDERATION	Head. Division of the World Ocean, Climate and Earth Sciences Ministry of Science and Technologies Executive Secretary, National Oceanographic Committee of the Russian Federation 11, Tverskaya Street Moscow 123 242 Tel: 7095 229 03 64 Fax: 7095 925 96 09	President, Association of Maritime Law 3B. Koptersky pr. Moscow 125319 Tel: 7 095 151 7588 Fax: 7 095 152 0916

Mr. YérimM02 inol pr.

SPAIN

D. Carlos PALOMO Instituto Español de Oceanografía Avenida del Brasil, 31 Madrid, 28020 Tel: 91 555 19 54 Fax: 91 555 1954 SPAIN

SUDAN

Dr. Dinar H.

Dr. Abdel Gadir D. EL HAG Director, Red Sea University c/o Mr. Mubarak Yahia Abbas Secretary-General National Commission for Education Science and Culture, P.O. Box 2324 KH Tel: 249 11 79888 Fax: 249-11-76030 Tlx: 21055 SUDAN

TUNISIA	
Prof. Ktari Mohamed HEDI President, Université de Sfax c/o Mr. Abdelbaki Hermassi L'Ambassadeur, Délégué Permanent Délégation Permanente de la Tunisie Auprès de l'UNESCO 1, rue Miollis 75732 Paris, Cedex 15 Tel: 33 1 45 68 2991 Fax: 33 1 40 56 0422 UNESCO HOUSE	Prof. El Abed AMOR Directeur Général Institut National Scientifique et Technique d'Océanographie et de Pêche 2025, Slammbo c/o Mr. Abdelbaki Hermassi L'Ambassadeur, Délégué Permanent Délégation Permanente de la Tunisie Auprès de l'UNESCO 1, rue Miollis 75732 Paris, Cedex 15 Tel: 33 1 45 68 2991 Fax: 33 1 40 56 0422 UNESCO HOUSE
UKRAINE	
Prof. Valeri EREMEEV Marine Hydrophysical Institute National Academy of Sciences of Ukraine 2, Kapitanska Str. Sebastopol 99 000 Crimea Tel: 380 692 54 04 52 Fax: 380 692 55 42 53 E-mail: <u>eremeev@mhi2.sebastopol.ua</u> eremeev@alpha.mhi.iuf.net UKRAINE	Prof. Yuri SHEM SHUCHENKO Director, Institute of State and Law National Academy of Sciences of Ukraine 4, Tryokhsvyatytelska Str. Kyiv Tel: 380 44 228 51 55 Fax: 380 44 228 54 74 e-mail: jus@ukrpack.net UKRAINE
UNITED KINGDOM	
Dr. Mike HEATH C/o Dr. David PUGH Southampton Oceanography Centre Empress Dock Southampton S014 32H Tel: 44 23 80 59 66 12 Fax: 44 23 80 59 63 95 e-mail: d.pugh@soc.soton.ac.uk UNITED KINGDOM	
URUGUAY	
Capitán de Navío Ricardo DUPONT RODRIGUEZ c/o Permanent Delegation of Uruguay UNESCO HOUSE	

4. <u>List of experts in the field of navigation, including pollution from vessels and by dumping, maintained by the</u> <u>International Maritime Organization</u> (communicated on 11 June 2003)

Mr. Patrick Quirk, General Manager of Maritime Safety and Environment Strategy, Australian Maritime

State Party	Nominations
Argentina	Capitan de Corbeta Auditor Guillermo Bartoletti
	Mr. Bill Hirst, Manager, Australian Survey and Land Information, Group's Boundaries Programme

Australia

Safety Authority

Losic No. 18 (2003) DOALOS/OLA - United Nations

State Party	Nominations
Luxembourg	 M. Marc Glodt, Commissaire du Gouvernement aux affaires maritimes M. Joël Mathieu, Conseiller technique auprès du Commissariat aux affaires maritimes
Maldives	Mr. Hussein Shareef, Deputy Director, Ministry of Transport and Civil Aviation Mr. Mahdhy Imad, Assistant Managing Director, Maldives Ports Authority
Mexico	Captain Manuel P. Flitsche, Head of the Third Section of the Naval Staff Captain Gabriel Rivera Miranda, Director of Navigation, Merchant Marine Affairs Division, Ministry of Communications and Transport
Nigeria	Mr. Green Ekeledo, Chief Nautical Officer Captain I.N. Ntiaidem, Deputy Government Inspector of Shipping
Norway	Mr. Jens Henning Kofoed, Adviser, The Maritime Directorate of Norway Mr. Atle Fretheim, Assistant Director General, The RoyaritimefMS.24 0.72 -33.6 ref587.64 efBT/TT16 1

Uganda

S.A.K. Magezi, Meteorology Department, Ministry of Natural Resources, Kampala J.T. Wambede,0007 Tc-0.0003 Twi5.2(y)4-0.0053i68c6a9 Tc-m956a9tr y oesources, K1d2 1 Tf6.7293 0 -23)